# HOW TO REACH THE UNIVERSITY

## Arriving by:

#### Sea

Ferry (Calais to Dover) – train services from Dover Priory to Canterbury East – bus to the University or by road using the A2 to Canterbury.

#### Euro Tunnel

Calais to Folkestone – by road to the M20 – A28 to Canterbury

#### Eurostai

Europe to Ashford or Ebbsfleet International stations – then by rail to Canterbury

#### Air

London Heathrow Airport – underground to Victoria Station – then by rail to Canterbury

London Heathrow Airport – Heathrow Express to Paddington Station – underground to St Pancras – then by rail to Canterbury London Gatwick Airport – Gatwick Express to Victoria Station – then by rail to Canterbury

London Gatwick Airport – Gatwick Express to Victoria Station – underground from Victoria to St Pancras – then by rail to Canterbury

National Express coach service is also available from the airports.

#### Rail

London (St Pancras) to Canterbury West (High-Speed train) London (Charing Cross or Waterloo East) to Canterbury West London (Victoria) to Canterbury East

Ebbsfleet International to Canterbury East Ashford International to Canterbury West

Then use local bus service or taxi to travel to the University.

#### Coach

Regular services run from London Victoria Coach Station to Canterbury Bus Station.

## Local bus services

The UNIBUS runs every 8-15 minutes, Triangle bus 4X runs every 30 minutes from Canterbury Bus Station. Both services stop at the University campus. Alight at the bus turning circle on University Road.

#### Road

#### To Canterbury

Via M25 clockwise: M25 junction 2 exit onto A2 Canterbury, continue on A2/M2, exit M2 junction 7 onto A2, follow signs to Canterbury.

Via M25 anticlockwise: M25 junction 5 continue ahead on M26(M20) signposted Maidstone, M20 junction 7 exit onto A249 Canterbury, A249 exit left onto M2 for Canterbury, exit M2 junction 7 onto A2 follow signs to Canterbury.

### Canterbury to the campus

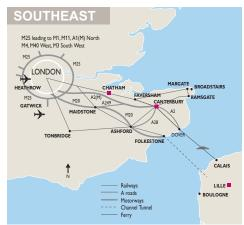
Via A2 eastbound/London: Rheims Way, London Road, A290 Whitstable Road, University Road.

Via A2 westbound/A28: Wincheap, Rheims Way, London Road, A290 Whitstable Road, University Road.

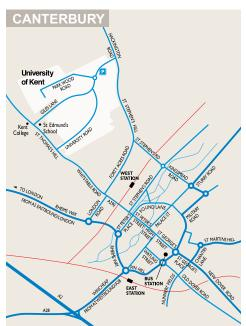
Satellite navigation postcode CT2 7NP (University Road), then follow signs for visitor parking.

See www.kent.ac.uk/maps and www.disabledgo.com

Recruitment and Admissions, T: +44 (0)1227 827272 Other information about the University, T: +44 (0)1227 764000



08/15



## Parking

Visitor parking on campus is available within five visitor Pay and Display car parks. Parking elsewhere is restricted and for permit holders only.


Visitors with restricted mobility can reserve a parking bay by contacting parking@kent.ac.uk or +44 (0)1227 823609.

Also see www.kent.ac.uk/estates/transport

The UK's European university







#### FINDING YOUR WAY AROUND THE CAMPUS to Whitstable and Herne Bay for disabled access Other buildings WOOLF National cycle route 1 D COLLEGE Visitor Pay and Display parking Cycle lock up C Alternative access for Taxi Rank Cycle lock up, sheltered with secure access Permit-holder parking only Main road Minor road В — Footpath --- Footpath unsuitable for No vehicular access G PARK WOOD COURTS Н **ELIOT** RUTHERFORD COLLEGE to Canterbury M No vehicular to Whitstable KEYNES Ρ TURING COLLEGE COLLEGE J12 Senate N3 Woodlands Buildings labelled on map F2 Nickle Court J13 Marlowe Building N4 Rothford A1 Sports Pavilion F3 Stock Court H3 Jennison Building J14 Locke Building N5 Olive Cottages Maintenance Centre F4 Kemsdale Court H4 Ingram Building J15 Eliot College Extension N6 Keynes College F5 Purchas Court D1 Estates Department Sports Centre N7 Turing College J16 Jarman Building D2 Design & Print Centre F6 Ellenden Court Canterbury Enterprise K1 Registry The Venue/Media Centre F7 Thornden Court D3 Cornwallis North-West Hub Mandela Building Visitor Reception F8 Grounds Maintenance D4 George Allen Wing H7 Stacey Building P4 Becket Court K3 Rutherford College Extension D5 Cornwallis West F9 Oaks Nursery Tanglewood P5 Eliot College K4 Rutherford College G1 Lypeatt Court Boiler House Woolf College Tyler Court P6 Careers and Employability Colyer-Fergusson Music G2 Woodys Bar J2 Cornwallis Lecture Theatre Service Rutherford Annexe Buildina G3 Park Wood Shop Cornwallis South & Q2 Beverley Farmhouse L1 Hothe Court Farmhouse Cornwallis North-East G4 Park Wood Administration South West Grimshill Court Other organisations E2 Cornwallis Maths Institute Building J4 Campus Security Denstead Court based on campus E3 Cornwallis South-East G5 Bishopden Court J6 Grimond Building Homestall Court Blackwell's Bookshop J14 G6 Farthings Court Octagon J7 UELT Building M1 Clowes Court Canterbury Enterprise Hub H6 E4 Darwin Houses G7 Marley Court J8 Banks M2 Willows Court Open Colleges Network H1 Kent Business School E5 Darwin College J9 Lumley Building M3 Tudor Court Kent and Medway N6 H2 Research and E6 Cornwallis East J10 Gulbenkian Theatre N1 Medical Centre Canterbury Innovation Centre Q3 to Canterbury F1 Bossenden Court Development Building J11 Templeman Library N2 Pharmacy Jobshop J14